

## GREEN LAKE COUNTY

571 County Road A, Green Lake, WI 54941

Original Post Date: 04/05/2018

**Amended\* Post Date:** 

# The following documents are included in the packet for the Land Information Council on April 13, 2018:

- 1) Agenda
- 2) Draft minutes from 01/08/18
- 3) Draft Supervisor District map <a href="https://gis.co.green-lake.wi.us/portal/apps/webappviewer/index.html?id=bb11f4d272994b">https://gis.co.green-lake.wi.us/portal/apps/webappviewer/index.html?id=bb11f4d272994b</a> 50a96b83cf0bb1fcc6
- 4) Land Information Plan Information



## GREEN LAKE COUNTY LAND INFORMATION COUNCIL

571 County Road A.

Green Lake, WI 54941-3188

## Land Information Council Meeting Notice

Date: April 9, 2018 Time: 1:00PM Green Lake County Government Center, Committee Room, 571 County Road A, Green Lake WI

## Amended AGENDA\*

# **Committee Members**

Harley Reabe Sarah Guenther Elizabeth Otto Amanda Toney Bob Schneider Paul Gunderson Mark Podoll Gerald Stanuch Don Lenz Matt Kirkman

Elizabeth Otto, Secretary

- 1. Call to Order
- 2. Pledge of Allegiance
- 3. Certification of Open Meeting Law
- 4. Agenda
- 5. Minutes 01/08/18
- 6. Public Comments (3 Min. Limit)
- 7. Correspondence
- 8. Supervisor District Map
- 9. County Fair Public Outreach-Land Information\*
- 10. Land Info Plan update
- 11. Commit to 2020 aerial funding
- 12. Land Information Officer Report
  - Update on Grant Projects
- 13. Resolutions/Ordinances
- 14. Training/Education
- 15. Future Council Activities
  - Future Meeting. Dates:
  - Future Agenda items for action & discussion
- 16. Adjourn

Kindly arrange to be present, if unable to do so, please notify our office. Sincerely, Elizabeth Otto

Please note: Meeting area is accessible to the physically disabled. Anyone planning to attend who needs visual or audio assistance, should contact the County Clerk's Office, 294-4005, not later than 3 days before date Of the meeting.

## GREEN LAKE COUNTY LAND INFORMATION COUNCIL January 8, 2018

The meeting of the Land Information Council was called to order by Harley Reabe at 1:00 PM on Monday, January 9, 2018 in the Committee Room, Green Lake County Government Center. The requirements of the open meeting law were certified as being met. The Pledge of Allegiance was recited.

Present: Harley Reabe Amanda Toney Sarah Guenther

Paul Gunderson Gerald Stanuch Liz Otto

Don Lenz Matt Kirkman Mark Podoll (1:17)

Absent: Bob Schneider

## **AGENDA APPROVAL**

Motion/second (Guenther/Lenz) to approve the agenda. All ayes. Motion Carried.

## **APPROVE MINUTES FROM 10/09/2017**

Motion/second (Gunderson/Toney) to approve the minutes from the October 9, 2017 meetings. All ayes. Motion carried.

**PUBLIC COMMENTS** – none

<u>CORRESPONDENCE</u> – none

## APPROVE CARRYOVER

Motion/second (Lenz/Kirkman) to approve the carryover funds of \$137,704.82. All ayes. Motion carried.

## APPROVE RENEWING WLIA GROUP MEMBERSHIP

Motion/second (Guenther/Gunderson) to renew the membership fee of \$200.00 to WLIA. All ayes. Motion carried.

## STATUS OF OLDER HARDCOPY PARCEL MAP BOOKS

Discussion held on the merits of continuing to update the hardcopy parcel map books which are kept in the Treasurer's office since they are updated online through GIS. Treasurer Amanda Toney stated many people still use the books and updates will be done when her office is fully staffed. A sign will be placed by the books stating that the official maps can be found online – the red books are not guaranteed for accuracy.

## **INTERACTIVE ONLINE SUPERVISOR DISTRICT MAPS**

GIS Specialist Jerry Stanuch gave a demonstration of what he can create for accessing information for county supervisors and their districts. *Motion/second (Otto/Lenz)* to proceed with implementing the process after the April election and to include a picture of each supervisor. All ayes. Motion carried.

## REVIEW FUTURE APPOINTMENTS AND ELECTION OF OFFICERS

Discussion held on the election and terms of officers and appointments to the Land Information Council. Clerk Otto will get clarification on this and report at the April meeting.

## LAND INFORMATION OFFICER REPORT

• Update on grant projects – Jerry Stanuch reported that there are currently four projects underway: PLSS corner,

Transcendent programming in the Treasurer's office, Emergency Services atlas, and LiDar. Contracts have been signed on the EMS atlas project and LiDar. Surveyor Don Lenz gave an update on the PLSS corners project.

## **RESOLUTIONS/ORDINANCES** – none

## $\underline{\textbf{TRAINING/EDUCATION}}-none$

## **FUTURE COUNCIL ACTIVITIES**

Future Meeting Dates: April 9, 2018 at 1:00 PM Future Agenda items for action & discussion:

## **ADJOURNMENT**

Chairman Reabe adjourned the meeting at 1:40 PM. Motion carried.

Submitted by:

Liz Otto County Clerk

# \*\*UNIFORM INSTRUCTIONS FOR PREPARING COUNTY LAND INFORMATION PLANS

March 2018

# Badger County Land Information Plan 2019-2021

## \*\*DELETE THIS EXPLANATION FROM THE FINAL DOCUMENT\*\*

## **Notes on Cover**

- Use this document as your new plan template.
- Delete the "UNIFORM INSTRUCTIONS" title box at the top of this page.
- Update other cover page text as appropriate.
- **Version.** The "Version" date below will automatically update when you save the document. There is no need to manually change the Version line.
- **Approved/Adopted.** The "Approved/Adopted" line should remain blank until the plan is approved by the county land information council and a date can be added, before the final plan is due on December 31, 2018.
- In the case of future amendments, plan to add a line on the document cover with amendment date.

\*\*Wisconsin Land Information Program
Wisconsin Department of Administration
101 East Wilson Street, 9th Floor
Madison, WI 53703
(608) 267-3369
www.doa.wi.gov/WLIP

Version: 2018-03-29

Approved/Adopted by Land Information Council on: 2018-\*\*-\*\*

# **CONTENTS**

EX	(ECUTIVE SUMMARY	3
1	INTRODUCTION	5
2	FOUNDATIONAL ELEMENTS	8
	PLSS	
	Parcel Mapping	11
	LiDAR and Other Elevation Data	14
	Orthoimagery	
	Address Points and Street Centerlines	16
	Land Use	
	Zoning	
	Administrative Boundaries	
	Other Layers	24
3	LAND INFORMATION SYSTEM	26
	Public Access and Website Information	
4	CURRENT & FUTURE PROJECTS	32
	Project Plan to Maintain Searchable Format (Benchmarks 1 & 2)	
	Project Plan for Parcel Completion (Benchmark 3)	
	Project Plan for PLSS (Benchmark 4)	38
	Project #1: Indexing of documents by geography in GIS	40
	Project #2: Title	40
	Project #3: Title	41
	Project #4: Title	
	Project #5: Title	
	Project #6: Title	
	Project #7: Title	
	Project #8: Title	
	Project #9: Title	43

## \*\*DELETE THIS EXPLANATION FROM THE FINAL DOCUMENT\*\*

## **SEE COMPLETE INSTRUCTIONS ON PAGE 3**

## **To Update Table of Contents**

- Click the top-most word, "CONTENTS" ▶ Click option to "Update Table . . . "▶" "Update entire table" ▶ OK
- Be sure to UPDATE TABLE OF CONTENTS before your final save!

## **To Determine What Shows Up in Table of Contents**

- The Table of Contents is built automatically from something called Microsoft Word "Styles."
- The template is programmed to display these Word Styles: *Heading 1* and *Heading 2*.
- Find them on the Style list in the Formatting toolbar.
- Text in the document formatted as *Heading 1* and *Heading 2* will show up in this Table of Contents. Alter the headings/styles as you wish. It is helpful for DOA staff if you keep *Heading 1* and *2* so they show in Table of Contents.

## To Delete a Text Box (Like This One)

• Click the box so that it appears as selected ▶ Hit "Delete" on keyboard or "Cut" to remove it.

# **EXECUTIVE SUMMARY**

#### \*\*DELETE THIS EXPLANATION FROM THE FINAL DOCUMENT\*\*

This document, the 2018 *Uniform Instructions for Preparing County Land Information Plans*, sets forth the directions and minimum plan elements for 2019-2021 county land information plans. The format is designed to assist counties in organizing their plan layout and meet the minimum requirements, which are detailed in this dual instructions/template document.

## **How to Use This Template**

- **Instructions** on using the Microsoft Word template document and on the plan process **appear in purple text and are surrounded by asterisks** to distinguish them from the language which should appear in the actual document.
- When it is time to write your plan, **delete** all purple instructional text, surrounded by asterisks.
- All black text should appear in the final document, unless otherwise noted.
- Examples are included but are only intended as guides.
- To paste in content from the Microsoft Word version of your 2016 plan:
  - Copy ► Right-click ► Paste Options: Merge Formatting
  - Tip: Add a command called "Paste and Merge Formatting" to the Quick Access Toolbar.
    - Word ► File ► Options ► Quick Access Toolbar ► Choose Commands From:
       Select "All Commands" from dropdown ► Scroll to "Paste and Merge Formatting" ► Click "Add>>" ► OK



This adds a one-click **Paste and Merge Formatting button** to your toolbar. Use it to paste in content that you want to match the destination (template) document style, but retain original formatting such as italics, hyperlinks, etc.

## **Executive Summary Directions**

Plans should begin with an executive summary, which explains the main components and takeaways from the plan in one page. Write for a general audience, not a technical audience. Remember that executive level decision-makers—such as county board members—may be a key audience for the executive summary. The following structure is recommended, but you may choose to adapt the summary.

**Paragraph 1: About this Document.** The first paragraph is broad. It lays out what the plan is in the most general terms. Clearly state the purpose(s) of the plan right away. You may copy the example on the next page.

**Paragraph 2: WLIP Background.** As the plans are mandated by statute for participation in the WLIP, it is important to provide brief context on the program for unfamiliar readers. Again, you may use the template paragraph. You may also choose to alter the paragraph to be specific to your county's history of WLIP funding.

**Paragraph 3: Land Information in the County.** Broadly describe how land records and GIS data are essential to the county and county services.

**Paragraph 4: Three-Year Mission Statement.** Include a mission statement for the land information office. A mission statement describes what an organization seeks to do. The mission statement can broadly mention your most significant projects (but details on how to achieve this mission through concrete goals and objectives should be laid out in Chapter 4).

#### **Three-Year Mission Statement – Examples**

- In the next three years, Badger County's Land Information Office strives to be recognized for its exceptional webmapping site, gains in governmental efficiencies by broadening the utilization of GIS, improvements in parcel mapping accuracy, and responsiveness to meeting the land records needs of residents and businesses.
- The Land Information Office will provide efficient and high-quality services to its residents and county departments by maintaining land records in an efficient manner, adopting standards to streamline the use of GIS data across departments, and provide services such as a more user-friendly webmapping service.
- Badger County's Land Information Office will provide geospatial data for the county's comprehensive planning process, inform future land use decision making, partner with county departments to integrate land records, and improve public access to land records online.

**Paragraph 5+: Projects Summary.** Recap your major projects from Chapter 4. You can use a bulleted list, a table, or perhaps list them in general terms in paragraph form.

## \*\* Executive Summary - Example/Template \*\*

**About this Document.** This document is a land information plan for Badger County prepared by the land information officer (LIO) and the Badger County land information council. Under state statute 59.72(3)(b), a "countywide plan for land records modernization" is required for participation in the Wisconsin Land Information Program (WLIP). The purpose of this document is twofold: 1) to meet WLIP funding eligibility requirements necessary for receiving grants and retaining fees for land information, and 2) to plan for county land records modernization in order to improve the efficiency of government and provide improved government services to businesses and county residents.

**WLIP Background.** The WLIP, administered by the Wisconsin Department of Administration, is funded by document recording fees collected by register of deeds at the county-level. In 2018, Badger County was awarded \$\_\*\*k in WLIP grants and retained a total of \$\_\*\*\* million in local register of deeds document recording fees for land information.

This plan lays out how funds from grants and retained fees will be prioritized. However, as county budgets are determined on an annual basis with county board approval, this plan provides estimated figures that are subject to change and are designed to serve planning purposes only.

**Land Information in Badger County.** Land information is central to county operations, as many essential services rely on accurate and up-to-date geospatial data and land records. A countywide land information system supports economic development, emergency planning and response, and a host of other citizen services. The Badger County land information system integrates and enables efficient access to information that describes the physical characteristics of land, as well as the property boundaries and rights attributable to landowners.

**Mission of the Land Information Office.** In the next three years, Badger County's Land Information Office strives to be recognized for its exceptional webmapping site, gains in governmental efficiencies by broadening the utilization of GIS, improvements in parcel mapping accuracy, and responsiveness to meeting the land records needs of residents and businesses.

**Land Information Office Projects.** To realize this mission, in the next three years, the county land information office will focus on the following projects:

Badger County Land Information Projects: 2019-2021		
Project #1	Indexing of documents by geography in GIS	
Project #2	Countywide integration of tax/assessment data with parcel polygons	
Project #3	100% PLSS remonumentation with survey grade GPS coordinates	
Project #4	Expansion of the use of mobile GPS/GIS technology	
Project #5	Document imaging improvements	
Project #6	Website development and hosting for improved access to land records	

The remainder of this document provides more details on Badger County and the WLIP, summarizes current and future land information projects, and reviews the county's status in completion and maintenance of the map data layers known as Foundational Elements.

# 1 INTRODUCTION

In 1989, a public funding mechanism was created whereby a portion of county register of deeds document recording fees collected from real estate transactions would be devoted to land information through a new program called the Wisconsin Land Information Program (WLIP). The purpose of the land information plan is to meet WLIP requirements and aid in county planning for land records modernization.

# The WLIP and the Land Information Plan Requirement

In order to participate in the WLIP, counties must meet certain requirements:

- Update the county's land information plan at least every three years
- Meet with the county land information council to review expenditures, policies, and priorities of the land information office at least once per year
- Report on expenditure activities each year
- Submit detailed applications for WLIP grants
- Complete the annual WLIP survey
- Subscribe to DOA's land information listserv
- Coordinate the sharing of parcel/tax roll data with the Department of Administration in a searchable format determined by DOA under s. 59.72(2)(a)

## LAND INFORMATION

Any physical, legal, economic or environmental information or characteristics concerning land, water, groundwater, subsurface resources or air in this state.

'Land information' includes information relating to topography, soil, soil erosion, geology, minerals, vegetation, land cover, wildlife, associated natural resources, land ownership, land use, land use controls and restrictions, jurisdictional boundaries, tax assessment, land value, land survey records and references, geodetic control networks, aerial photographs, maps, planimetric data, remote sensing data, historic and prehistoric sites and economic projections.

- Wis. Stats. section 59.72(1)(a)

Any grants received and fees retained for land information through the WLIP must be spent consistent with the county land information plan.

## \*\*DELETE THIS FROM THE FINAL DOCUMENT\*\*

Again, this general text (in black) is for unfamiliar readers, such as members of a county board. Edit or add text as you deem appropriate for your audience.

The *Uniform Instructions for Preparing County Land Information Plans* are designed as a template, but leave flexibility as to how counties may choose to address the minimum plan components. The county is able to include as much detail as necessary to make the planning process useful at the local level.

## **Act 20 and the Statewide Parcel Map Initiative**

A major development for the WLIP occurred in 2013 through the state budget bill, known as Act 20. It directed the Department of Administration (DOA) to create a statewide digital parcel map in coordination with counties.

Act 20 also provided more revenue for WLIP grants, specifically for the improvement of local parcel datasets. The WLIP is dedicated to helping counties meet the goals of Act 20 and has made funding available to counties in the form of Strategic Initiative grants to be prioritized for the purposes of parcel/tax roll dataset improvement.

For Strategic Initiative grant eligibility, counties are required to apply WLIP funding toward achieving certain statewide objectives, specified in the form of "benchmarks." Benchmarks for parcel data—standards or achievement levels on data quality or completeness—were determined through a

participatory planning process. Current benchmarks are detailed in the WLIP grant application, as will be future benchmarks.

## WLIP Benchmarks (For 2016-2018 Grant Years)

- Benchmark 1 & 2 Parcel and Zoning Data Submission/Extended Parcel Attribute Set Submission
- Benchmark 3 Completion of County Parcel Fabric
- Benchmark 4 Completion and Integration of PLSS

More information on how Badger County is meeting these benchmarks appears in the Foundational Elements section of this plan document.

## **County Land Information System History and Context**

The history of land information in Badger County  $\dots$  \*\*

## \*\*DELETE THIS FROM THE FINAL DOCUMENT\*\*

In Chapter 1 of the plan, the county should provide an overview of the county's land records modernization efforts, dating back to when the WLIP was established in 1989 if possible. You may be brief here, or provide as much detail as desired.

To paste in content from the previous Microsoft Word version of your plan:

Copy ► Right-click ► Paste Options: Merge Formatting

## **County Land Information Plan Process**

County land information plans were initially updated every five years. However, as a result of Act 20, counties must update and submit their plans to DOA for approval every three years. The 2019-2021 plan, completed at the end of 2018, is the second post-Act 20 required update.

## \*\*DELETE THIS FROM THE FINAL DOCUMENT\*\*

The minimum planning horizon for these documents is three years. The plan may incorporate a planning horizon that is longer if the needs and priorities of the participants warrant.

You may optionally include other information about the plan writing process here, such as meeting dates and county-level approval dates.

**DELETE THIS FROM THE FINAL DOCUMENT**		
County Land Information Plan Timeline		
March 31, 2018	DOA update of plan instructions/template	
April-September 2018	Counties work on land info plans	
October 1, 2018	Complete draft <b>plans due October 1</b> , but <u>sooner</u> is advised!	
OctDecember 31, 2018	Plan review, approval, and finalization process	
December 31, 2018	Final county land info plans due with documentation of county land info council approval (2019 WLIP grant application also due December 31st)	

## **Plan Participants and Contact Information**

Another requirement for participation in the WLIP is the county land information council, established by legislation in 2010. The council is tasked with reviewing the priorities, needs, policies, and expenditures of a land information office and advising the county on matters affecting that office.

According to s. 59.72(3m), Wis. Stats., the county land information council is to include:

- Register of Deeds
- Treasurer
- Real Property Lister or designee
- Member of the county board
- Representative of the land information office
- A realtor or member of the Realtors Association employed within the county
- A public safety or emergency communications representative employed within the county
- County surveyor or a registered professional land surveyor employed within the county
- Other members of the board or public that the board designates

The land information council must have a role in the development of the county land information plan, and DOA requires county land information councils to approve final plans.

This plan was prepared by the county LIO, the Badger County Land Information Council, and others as listed below.

Name	Title	Affiliation	Email	Phone
+ ROD Name**	Register of Deeds, Land Information Officer	Adams County Land Information Office	jhelgeson@co.adams.wi.us	608-339-4206
+ Treasurer Name**	County Treasurer	Adams County Treasurer's Office	msmith@co.adams.wi.us	608-333-1234
+ **	Real Property Lister			
+ **	County Board Member			
+ **	Land Information Office Representative			
+ **	Realtor			
+ **	Public Safety Officer			
+ **	County Surveyor			
**				
**				
**				

<sup>+</sup> Land Information Council Members designated by the plus symbol

\*\*DELETE THIS FROM THE FINAL DOCUMENT\*\*

Fill in the table above. Add any locally-relevant information. Delete any unused rows.

# 2 FOUNDATIONAL ELEMENTS

Counties must have a land information plan that addresses development of specific datasets or map layer groupings historically referred to as the WLIP Foundational Elements. Foundational Elements incorporate nationally-recognized "Framework Data" elements, the major map data themes that serve as the backbone required to conduct most mapping and geospatial analysis.

In the past, Foundational Elements were selected by the former Wisconsin Land Information Board under the guiding idea that program success is dependent upon a focus for program activities. Thus, this plan places priority

## **FOUNDATIONAL ELEMENTS**

PLSS

Parcel Mapping
LiDAR and Other Elevation Data

Orthoimagery

Address Points and Street Centerlines

Land Use

Zoning

Administrative Boundaries

Other Layers

on certain elements, which must be addressed in order for a county land information plan to be approved. Beyond the county's use for planning purposes, Foundational Element information is of value to state agencies and the WLIP to understand progress in completion and maintenance of these key map data layers.

#### \*\*DELETE THIS FROM THE FINAL DOCUMENT\*\*

The list of WLIP's Foundational Elements has evolved with each update of the county land information plan instructions. They are a guideline of what counties need to address in their plans at a minimum. As the list of layers in this document is not exhaustive, counties are **welcome to insert additional layers** for geospatial data categories stewarded by the county that are of importance to local business needs.

Do not delete Foundational Element headings. If an element or layer does not apply to your county:

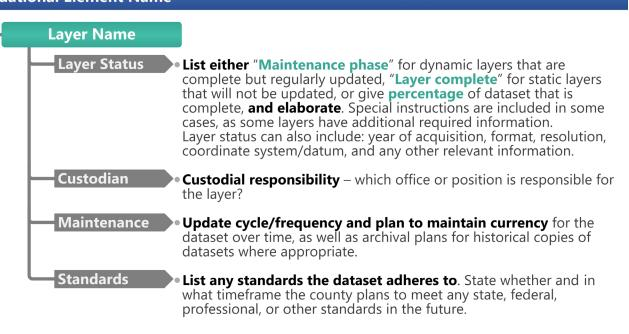
 Under Layer Status, type "Badger County does not have a \_\_ layer" then delete subheadings for Custodian/Maintenance/Standards for that particular layer

**Foundational Element Subheadings** are shown in the image below. You may **delete the image** from the final document (but the first Foundational Element, PLSS, must start at the <u>top</u> of a fresh page.)

For each layer listed under a Foundational Element, the plan should address:

1) Layer Status, 2) Custodian, 3) Maintenance, and 4) Standards.

## **Foundational Element Name**



## PLSS

## **Public Land Survey System Monuments**

## **Layer Status**

## \*\*DELETE THIS FROM THE FINAL DOCUMENT\*\*

The "Layer Status" section for PLSS is unique, because it contains a table with several required questions. For the PLSS Foundational Element, the table below documents Layer Status.

The PLSS section must 1) start at the <u>top</u> of a page in the final plan document, beginning with the heading for "PLSS." Do not delete rows from the table.

	PLSS Layer Status	
		Status/Comments
	Number of PLSS corners (selection, ¼, meander) <b>set in original government survey</b> that can be remonumented in your county	**
	Number and percent of PLSS corners capable of being remonumented in your county that have been remonumented	**
	Number and percent of remonumented PLSS corners with survey grade coordinates (see below for definition)  • SURVEY GRADE – coordinates collected under the direction of a Professional Land Surveyor, in a coordinate system allowed by 236.18(2), and obtained by means, methods and equipment capable of repeatable 2 centimeter or better precision  • SUB-METER – point precision of 1 meter or better  • APPROXIMATE – point precision within 5 meters or	**
	coordinates derived from public records or other relevant information  Number and percent of survey grade PLSS corners	**
	integrated into county digital parcel layer  Number and percent of non-survey grade PLSS corners	**
	integrated into county digital parcel layer Tie sheets available online?	• ** **Answer: Yes or No. If yes, provide URL for tie sheet search here**
	Percentage of remonumented PLSS corners that have <b>tie sheets available online</b> (whether or not they have corresponding coordinate values)	• **
**NEW**	Percentage of remonumented PLSS corners that have tie sheets available online (whether or not they have corresponding coordinate values) and a corresponding URL path/hyperlink value in the PLSS geodatabase	**
	PLSS corners believed to be remonumented based on filed tie-sheets or surveys, but do not have coordinate values	**
	Approximate number of PLSS corners believed to be lost or obliterated	**
**NEW**	Which system(s) for <b>corner point identification/ numbering</b> does the county employ (e.g., the Romportl point numbering system known as Wisconsin Corner Point Identification System, the BLM Point ID Standard, or other corner point ID system)?	**Answer: Name all corner point ID systems used in the county.  Explain if a different point ID system is used in a particular area/region.  If the county uses a unique naming convention/standard for point identification, describe how it breaks down in detail.**
**NEW**	Does the county contain any <b>non-PLSS areas</b> (e.g., river frontage long lots, French land claims, private claims, farm lots, French long lots, etc.) or any special situations regarding PLSS data for tribal lands?	** **Answer: <b>Yes</b> or <b>No</b> .  If yes, provide explanation.**
	Total number of PLSS corners along each bordering county	• **
	Number and percent of PLSS corners remonumented along each county boundary  Number and percent of remonumented PLSS corners along	• ** • **
	each county boundary with survey grade coordinates In what ways does your county collaborate with or plan to collaborate with neighboring counties for PLSS updates on shared county borders?	**

#### Custodian

\*\*

#### \*\*DELETE THIS FROM THE FINAL DOCUMENT\*\*

**Custodian: Custodial responsibility** – which office or position is responsible for the layer?

#### Maintenance

• \*\*

#### \*\*DELETE THIS FROM THE FINAL DOCUMENT\*\*

**Maintenance: Update cycle/frequency and plan to maintain currency** for the dataset over time, as well as archival plans for historical copies of datasets where appropriate.

#### **Standards**

- Statutory Standards for PLSS Corner Remonumentation
  - s. 59.74, Wis. Stats. Perpetuation of section corners, landmarks.
  - s. 60.84, Wis. Stats. Monuments.
  - ch. A-E 7.08, Wis. Admin. Code, U.S. public land survey monument record.
  - ch. A-E 7.06, Wis. Admin. Code, Measurements.
  - s. 236.15, Wis. Stats. Surveying requirement.
- SURVEY GRADE standard from Wisconsin County Surveyor's Association:
  - **SURVEY GRADE** coordinates collected under the direction of a Professional Land Surveyor, in a coordinate system allowed by 236.18(2), and obtained by means, methods and equipment capable of repeatable 2 centimeter or better precision
  - **SUB-METER** point precision of 1 meter or better
  - APPROXIMATE point precision within 5 meters or coordinates derived from public records or other relevant information

\*\*

#### \*\*DELETE THIS FROM THE FINAL DOCUMENT\*\*

#### **Standards**

- List any standards the dataset adheres to.
- State whether and in what timeframe the county plans to meet any state, federal, professional, or other standards in the future.
- If you meet the statutory standards listed, keep them in the document for reference.
- If the dataset does **not** meet a standard that is listed and there are no plans to meet it, explain.

## Other Geodetic Control and Control Networks

e.g., HARN, Height Mod., etc.

**Layer Status** 

\*\*

## \*\*DELETE THIS FROM THE FINAL DOCUMENT\*\*

If an element or layer does not apply to your county:

 Under Layer Status, type "Badger County does not have a \_ layer" then delete subheadings for Custodian/Maintenance/Standards

Add sections for sub-themes for relevant layers as needed.

#### Custodian

\*\*

#### Maintenance

\*\*

#### **Standards**

• \*\*

## **Parcel Mapping**

## **Parcel Geometries**

## **Layer Status**

• **Progress toward completion/maintenance phase:** County-wide parcel layer is . . .\*\* In Badger County, 100% of the county's parcels are available in a commonly-used digital GIS format.

\*\*DELETE THIS FROM THE FINAL DOCUMENT\*\*

## **Layer Status**

- Progress toward completion/maintenance phase: State progress toward completion/ maintenance phase. If county-wide digital parcel layer has reached maintenance phase, include the sentence, "In Badger County, 100% of the county's parcels are available in a commonly-used digital GIS format."
- Projection and coordinate system: \*\*

\*\*DELETE THIS FROM THE FINAL DOCUMENT\*\*

- **Projection and coordinate system**: Provide projection and coordinate system used.
- **Integration of tax data with parcel polygons:** The county does <u>not</u> have a parcel polygon model that directly integrates tax/assessment data as parcel attributes.
- The county does have a parcel polygon model that directly integrates tax/assessment data as parcel attributes.

\*\*DELETE THIS FROM THE FINAL DOCUMENT\*\*

• Integration of tax data with parcel polygons:

**Select one** and delete the one that does not apply.

- The county does <u>not</u> have a parcel polygon model that directly integrates tax/assessment data as parcel attributes.
- The county does have a parcel polygon model that directly integrates tax/assessment data as parcel attributes.
- **Esri Parcel Fabric/LGIM Data Model:** The county does <u>not</u> use or plan to implement the Esri Parcel Fabric Data Model, and/or Esri's Local Government Information Model.
- The county does use or plan to implement the Esri Parcel Fabric Data Model, and/or Esri's Local Government Information Model.

\*\*DELETE THIS FROM THE FINAL DOCUMENT\*\*

• Esri Parcel Fabric/LGIM Data Model:

**Select one** and delete the one that does not apply.

- The county does <u>not</u> use or plan to implement the Esri Parcel Fabric Data Model, and/or Esri's Local Government Information Model
- The county does use or plan to implement the Esri Parcel Fabric Data Model, and/or Esri's Local Government Information Model ▶ Specify which and explain
- Online Parcel Viewer Software/App and Vendor name: \_\_\*\*

\*\*DELETE THIS FROM THE FINAL DOCUMENT\*\*

- Online Parcel Viewer Software/App and Vendor name:
- Provide the name of the **app/software** used in the county's online parcel viewer, and **contractor/vendor** name if applicable. (This information was in the "Public Access" table in the 2016-2018 plan template.)
- Some common options are:
  - **WebGUIDE Xtreme (WGX)** from contractor/vendor Applied Data Consultants
  - Esri ArcGIS Map Viewer \*\*Contractor name OR In-house
  - Esri ArcGIS Map Viewer from contractor/vendor Pro-West & Associates Inc.
  - Esri Web AppBuilder for ArcGIS (custom) \*\*Contractor name OR In-house
  - Esri Web AppBuilder for ArcGIS w/Tax Parcel Viewer \*\*Contractor name OR In-house
  - Geocortex Essentials or Geocortex/Esri from contractor/vendor Ruekert-Mielke
  - Custom (\*\*Specify) \*\*Contractor OR In-house
- Unique URL path for each parcel record: \_\_\*\*

## \*\*NEW\*\*

#### \*\*DELETE THIS FROM THE FINAL DOCUMENT\*\*

- Unique URL path for each parcel record: Does the county have unique URL path for each parcel record, from which one can view the **specific** parcel's attribute information and other land records (such as detailed assessment data, the tax bill for that parcel, information on recorded documents, permits, link to assessor's record for that specific parcel, zoning information, etc.).
- Answer: Yes or No.
  - If yes, include a list of information that can be accessed through the unique parcel URL.
  - If yes, is the URL stable?
  - If yes, could the unique URL values be exported?

#### Custodian

\*\*

## Maintenance

- Update Frequency/Cycle. Parcel polygons are updated \_\_\*\*
- \*\*

## **Standards**

- Data Dictionary: \_\_\*\*
- \*\*

#### \*\*DELETE THIS FROM THE FINAL DOCUMENT\*\*

#### **Standards**

- Data Dictionary:
  - Describe the data dictionary for the parcel dataset.
  - Is it a separate document or in the dataset's metadata?
  - Specify whether there are definitions/explanations of any county-specific notations.
  - If the dataset lacks a data dictionary and there are no plans to create one, explain.
- List any standards the dataset adheres to.
- State whether and in what timeframe the county plans to meet any state, federal, professional, or other standards in the future.

## **Assessment/Tax Roll Data**

## **Layer Status**

- Progress toward completion/maintenance phase: NA
- Tax Roll Software/App and Vendor name: \*\*
- Municipal Notes: \*\*

## \*\*DELETE THIS EXPLANATION FROM THE FINAL DOCUMENT\*\*

## **Layer Status**

- **Progress toward completion/maintenance phase:** NA (This is not applicable, since assessment/tax roll data is not a GIS data layer and is updated throughout the year.)
- Tax Roll Software/App and Vendor name:

Include the name of software vendor(s) the county utilizes and/or who the county contracts with to prepare assessment and tax roll data and/or tax bills.

- Some common options are:
  - Ascent Land Records Suite from contractor/vendor Transcendent Technologies
  - Property Assessment & Tax Billing Module from contractor/vendor GCS Software
  - Novus from contractor/vendor Manatron/Thomson Reuters
  - Custom AS-400 \*\*Contractor OR In-house
  - Custom (\*\*Specify) from contractor/vendor ACS/Xerox/Conduent
  - Custom (\*\*Specify) \*\*Contractor OR In-house (County responses will aggregated to update the WLIP map of Tax\_Parcel\_Software\_Vendors)

## • Municipal Notes:

- Note any special municipal situations—e.g., municipalities who do their own tax listing, or municipalities who maintain and submit their tax roll to DOR independently of the county.
- If there are no special municipal notes, answer with "NA"

#### Custodian

\*\*

#### Maintenance

- Maintenance of the Searchable Format standard: To maintain the Searchable Format standard, the county will \_\_\*\*
- Searchable Format Workflow: \*\*

\*\*NEW\*\*

\*\*DELETE THIS FROM THE FINAL DOCUMENT\*\*

#### Maintenance

- Maintenance of the Searchable Format standard:
  - Describe how the county will maintain the Searchable Format standard for parcel/tax roll data (in about 300 characters or less).
  - The details of the Searchable Format can be found in the parcel Submission Documentation.
  - For counties who <u>utilize</u> WLIP Strategic Initiative <u>funding</u> for the purpose of preparing the annual parcel/tax roll data submission to DOA for the Parcel Initiative, you must include a *Project Plan to Maintain Searchable Format* (Benchmarks 1 & 2) in Chapter 4.

\*\*NEW\*\*

Searchable Format Workflow:

Select one and paste in:

- The county maintains parcel/tax roll data in the Searchable Format or close enough to the Searchable Format that little to no human labor is required for the annual submission of parcel/tax roll data to DOA.
- The county maintains parcel/tax roll data in such a way that requires significant formatting every year—whether by the county staff in-house, or a third-party contractor/vendor.

#### **Standards**

- Wisconsin Department of Revenue Property Assessment Manual and attendant DOR standards
- DOR XML format standard requested by DOR for assessment/tax roll data
- \*\*

\*\*DELETE THIS FROM THE FINAL DOCUMENT\*\*

## **Standards**

- List any standards the dataset adheres to.
- State whether and in what timeframe the county plans to meet any state, federal, professional, or other standards in the future.
- If you meet the statutory standards listed, keep them in the document for reference.

## Non-Assessment/Tax Information Tied to Parcels

e.g., Permits, Easements, Non-Metallic Mining, Brownfields, Restrictive Covenants

**Layer Status** 

\*\*

Custodian

\*\*

Maintenance

\*\*

**Standards** 

• \*\*

## **ROD Real Estate Document Indexing and Imaging**

#### **Layer Status**

- Grantor/Grantee Index: \*\*
- Tract Index: \*\*
- Imaging: \*\*

## ROD Software/App and Vendor Name: \*\*

\*\*DELETE THIS EXPLANATION FROM THE FINAL DOCUMENT\*\*

## **Layer Status**

- Grantor/Grantee Index: Describe.
- Tract Index:
  - Give status
  - Specify whether tract indexing is parcel PIN-based or PLSS-based
  - Specify what sort of documents the county's tract indexing encompasses
- Imaging: Describe.
- ROD Recorded Documents Software/App and Vendor name:

Include the name of software vendor(s) the county utilizes and/or who the county contracts with to make recorded documents available online.

- Some common options are:
  - Laredo/Tapestry from contractor/vendor Fidlar
  - Landshark from contractor/vendor Trimin
  - GCS Web Portal from contractor/vendor GCS Software
  - Custom (\*\*Specify) \*\*Contractor OR In-house
    - \* Include notes on fee structure/subscription fees if applicable
  - If ROD documents are not available online, type:

ROD documents are not available online in Badger County

## Custodian

County Register of Deeds

## Maintenance

\*\*

#### **Standards**

- s. 59.43, Wis. Stats. Register of deeds; duties, fees, deputies.
- ch. 706, Wis. Stats. Conveyances of real property; Recording; Titles.
- \*\*

## **LiDAR and Other Elevation Data**

## **LiDAR**

## **Layer Status**

- Most recent acquisition year: 20\*\*
- Accuracy: \*\*
- Post spacing: \*\*
- Contractor's standard, etc.: \*\*
- \*\*
- Next planned acquisition year: 20\*\*

\*\*DELETE THIS EXPLANATION FROM THE FINAL DOCUMENT\*\*

## **Layer Status**

- **Most recent acquisition:** Provide **year** of most recent acquisition.
- Specify the accuracy, post spacing, contractor's standard, etc. if known
- **Next planned acquisition year:** If there is a year planned for next acquisition, provide the year of next planned acquisition.

#### Custodian

• \*\*

## Maintenance

• \*\*

## **LiDAR Derivatives**

e.g., Bare-Earth Digital Terrain Model (DTM), Bare-Earth Elevation Contours, Bare-Earth Digital Elevation Model (DEM), Digital Surface Model (DSM), etc.

**Layer Status** 

\*\*

Custodian

\*\*

Maintenance

\*\*

Standards

• \*\*

## **Other Types of Elevation Data**

**Layer Status** 

\*\*

Custodian

\*\*

Maintenance

\*\*

**Standards** 

• \*\*

## Orthoimagery

## **Orthoimagery**

**Layer Status** 

- Most recent acquisition year: 20\*\*
- Resolution: \*\*
- Contractor's standard: \*\*
- \*\*
- Next planned acquisition year: 20\*\*
- WROC participation in 2020: \*\*

\*\*DELETE THIS EXPLANATION FROM THE FINAL DOCUMENT\*\*

## **Layer Status**

- **Progress toward acquisition:** Provide **year** of most recent acquisition.
- Specify the resolution, contractor's standard, etc. for existing dataset.
- **Next planned acquisition year:** If there is a year planned for next acquisition, provide the year of next planned acquisition. Provide any notes on update cycle.
- WROC participation in 2020:
  - Specify either:
    - Confirmed participating in WROC 2020
    - Will not participate
    - Unsure about participation Explain\*\*

## Custodian

\*\*

```
Maintenance

**
Standards
```

\*\*

## **Historic Orthoimagery**

Layer Status

• \*\*

Custodian

• \*\*

Maintenance

• \*\*

Standards

• \*\*

## **Other Types of Imagery**

e.g., Oblique Imagery, Satellite Imagery, Infra-red, etc.

Layer Status

\*\*

Custodian

\*\*

Maintenance

\*\*

Standards

• \*\*

## **Address Points and Street Centerlines**

## **Address Point Data**

Layer Status

• \*\*

Custodian

• \*\*

Maintenance

• \*\*

Standards

• \*\*

## **Building Footprints**

Layer Status

\*\*

Custodian

\*\*

Maintenance

\*\*

```
Standards

• **
```

## **Other Types of Address Information**

e.g., Address Ranges

**Layer Status** 

\*\*

Custodian

\*\*

Maintenance

\*\*

**Standards** 

\*\*

## **Street Centerlines**

**Layer Status** 

\*\*

Custodian

• \*\*

Maintenance

\*\*

**Standards** 

\*\*

## **Rights of Way**

**Layer Status** 

\*\*

Custodian

\*\*

Maintenance

• \*\*

**Standards** 

• \*\*

## **Trails**

## e.g., Recreational Trails

**Layer Status** 

\*\*

Custodian

\*\*

Maintenance

• \*\*

**Standards** 

\*\*

## **Land Use**

## **Current Land Use**

**Layer Status** 

• \*\*

Custodian

\*\*

Maintenance

\*\*

**Standards** 

\*\*

## **Future Land Use**

**Layer Status** 

• \*\*

Custodian

\*\*

Maintenance

\*\*

#### **Standards**

- s. 66.1001, Wis. Stats. Comprehensive planning.
- \*\*

## \*\*DELETE THIS FROM THE FINAL DOCUMENT\*\*

#### **Standards**

- List any standards the dataset adheres to.
- Future land use maps are typically created through a community's comprehensive planning process.
  - If a future land use map is created as part of an adopted comprehensive plan(s), then it can be assumed to meet the standards in s. 66.1001
  - According to s. 66.1001, beginning on January 1, 2010, if a town, village, city, or county enacts or amends an official mapping, subdivision, or zoning ordinance, the enactment or amendment ordinance must be consistent with that community's comprehensive plan.
  - Future land use mapping for a county may be a patchwork of maps from comprehensive plans adopted by municipalities and the county.

## **Zoning**

## **County General Zoning**

## **Layer Status**

\*\*

#### \*\*DELETE THIS FROM THE FINAL DOCUMENT\*\*

Note. The zoning section for the 2016-2018 plans used to group all of the "County Special Purpose Zoning" layers together under one sub-heading. Now the county-level zoning layers are separated out.

## **County General Zoning: Layer Status**

## \*\*NEW\*\*

## **LINE 1**. Select one of the options below and paste it in Layer Status:

-- Not administered by county.

This means the COUNTY does not administer a general zoning ordinance (although some municipalities within it might).

- ▶ Then delete the Custodian/Maintenance/Standards sections below.
- -- Administered by county but not in GIS format.

This means the COUNTY does administer a general zoning ordinance, but does not have a GIS representation of the boundaries.

- ▶ Then delete the Custodian/Maintenance/Standards sections below.
- -- The County does maintain a GIS representation of county general zoning boundaries.
  - ▶ Proceed to describe Layer Status, and complete Custodian/Maintenance/Standards.

#### Custodian

• \*\*

#### Maintenance

\*\*

#### **Standards**

• \*\*

## **Shoreland Zoning**

#### **Layer Status**

\*\*

#### \*\*DELETE THIS FROM THE FINAL DOCUMENT\*\*

## \*\*NEW\*\*

#### **Shoreland Zoning: Layer Status**

## **LINE 1**. Select one of the options below and paste it in Layer Status:

-- Not administered by county.

This means the COUNTY does not administer a shoreland zoning ordinance (although some municipalities within it might).

- ▶ Then delete the Custodian/Maintenance/Standards sections below.
- -- Administered by county but not in GIS format.

This means the COUNTY does administer a shoreland zoning ordinance, but does not have a GIS representation of the boundaries.

- ▶ Then delete the Custodian/Maintenance/Standards sections below.
- -- The County does maintain a GIS representation of county shoreland zoning boundaries.
  - ▶ Proceed to describe Layer Status, and complete Custodian/Maintenance/Standards.

## Custodian

\*\*

#### Maintenance

\*\*

#### **Standards**

\*\*

## **Farmland Preservation Zoning**

## **Layer Status**

- \*\*
- Year of certification: \*\*

## \*\*DELETE THIS FROM THE FINAL DOCUMENT\*\*

## **Farmland Preservation Zoning: Layer Status**

## \*\*NEW\*\*

## **LINE 1**. Select one of the options below and paste it in Layer Status:

-- Not administered by county.

This means the COUNTY does not administer a farmland preservation zoning ordinance (although some municipalities within it might).

- ▶ Then delete the Custodian/Maintenance/Standards sections below.
- -- Administered by county but not in GIS format.

This means the COUNTY does administer a farmland preservation zoning ordinance, but does not have a GIS representation of the boundaries.

- ▶ Then delete the Custodian/Maintenance/Standards sections below.
- -- The County does maintain a GIS representation of county farmland preservation zoning boundaries.
  - ▶ Proceed to describe Layer Status in LINE1, LINE2, and complete Custodian/Maintenance/Standards.



## **LINE 2. Year of certification:**

- Give year of most recent certification of farmland preservation zoning ordinance by DATCP.
  - Specify whether the GIS dataset is updated to reflect re-zones in/out of districts since certification.

#### Custodian

\*\*

#### Maintenance

• \*\*

#### **Standards**

\*\*

## Floodplain Zoning

## **Layer Status**

- \*\*
- \*\*
- \*\*

\*\*DELETE THIS FROM THE FINAL DOCUMENT\*\*

## Floodplain Zoning: Layer Status

## \*\*NEW\*\*

## LINE 1. Select one of the options below and paste it in Layer Status:

-- Not administered by county.

This means the COUNTY does not administer a floodplain zoning ordinance (although some municipalities within it might).

- ▶ Then delete the Custodian/Maintenance/Standards sections below.
- -- Administered by county but not in GIS format.

This means the COUNTY does administer a floodplain zoning ordinance, but does not have a GIS representation of the boundaries.

- ▶ Then delete the Custodian/Maintenance/Standards sections below.
- -- The County does maintain a GIS representation of floodplain zoning boundaries.
  - ▶ Proceed to describe Layer Status, starting with the options immediately below:



## LINE 2. Select one of the options below and paste it in Layer Status:

- The county's floodplain zoning GIS data is the same as/identical to the FEMA map.
- The county's floodplain zoning GIS data is <u>not</u> the same as/identical to the FEMA map. Explain.



## **LINE 3 AND BEYOND.** If any of the below apply, **paste the appropriate text** into Layer Status. Then explain how/why it applies.

- Limited Boundary Adjustment/Fill in Flood Fringe Some counties may have more restrictive ordinances than FEMA's maps depict—due to "limited boundary adjustment" where there is fill in the floodfringe (e.g., Brown, Walworth, Waukesha, others).
- Letters of Maps Change FEMA Flood Insurance Rate Maps (FIRMs) can be changed through "Letters of Maps Change," which is comprised of a few things: Letters of Map Amendment, Letters of Map Revision, and Letters of Map Revision Based on Fill. These are documents issued by FEMA that officially remove a property and/or structure from the floodplain. They are collectively called Letters of Map Change.
   If your county floodplain zoning ordinance does not conform to a federal Letter of Map Amendment, explain.
- PL-566 (PL-566 Watershed Program) Breach Routes Some counties may have more restrictive ordinances than FEMA's maps depict—due to PL-566 Breach Routes, under the Watershed Protection and Flood Prevention Act administered by USDA (see e.g., Vernon County zoning ordinance).
- **Any Other Case(s)** where the county maintains a GIS map layer that does not identically match the FEMA data. Explain.

#### Custodian

\*\*

#### Maintenance

• \*\*

#### **Standards**

• \*\*

## **Airport Protection**

**Layer Status** 

• \*\*

## Airport protection zoning map depicts: \*\*

\*\*DELETE THIS FROM THE FINAL DOCUMENT\*\*

## **Airport Protection: Layer Status**

## \*\*NEW\*\*

## LINE 1. Select one of the options below and paste it in Layer Status:

-- Not administered by county.

This means the COUNTY does not administer an airport protection zoning ordinance (although some municipalities within it might).

- ▶ Then delete the Custodian/Maintenance/Standards sections.
- -- Administered by county but not in GIS format.

This means the COUNTY does administer an airport protection zoning ordinance, but does not have a GIS representation of the boundaries.

- ▶ Then delete the Custodian/Maintenance/Standards sections.
- -- The County does maintain a GIS representation of airport protection zoning boundaries.
  - ▶ Proceed to describe Layer Status, starting with the options immediately below:

\*\*NEW\*\*

**LINE 2 AND BEYOND.** If any of the below apply, **paste the appropriate text** into Layer Status. Then explain how/why it applies.

- Airport protection zoning map depicts:
  - -- Height limitation restrictions
  - -- General zoning overlay for airport protection
  - -- Other—include/explain all that apply

#### Custodian

\*\*

## Maintenance

\*\*

#### **Standards**

• \*\*

## **Municipal Zoning Information Maintained by the County**

e.g., Town, City and Village, Shoreland, Floodplain, Airport Protection, Extra-Territorial, Temporary Zoning for Annexed Territory, and/or Zoning Pursuant to a Cooperative Plan

**Layer Status** 

\*\*

## Custodian

\*\*

#### Maintenance

\*\*

#### **Standards**

• \*\*

## **Administrative Boundaries**

#### **Civil Division Boundaries**

e.g., Towns, City, Villages, etc.

**Layer Status** 

\*\*

#### Custodian

• \*\*

#### Maintenance

\*\*

#### **Standards**

\*\*

## **School Districts**

**Layer Status** 

- Progress toward completion/maintenance phase: \*\*
- Relation to parcels: \*\*
  - Attributes linked to parcels: \*\*

\*\*DELETE THIS FROM THE FINAL DOCUMENT\*\*

## **Layer Status**

- State progress toward completion/maintenance phase
- **Relation to parcels**: Specify whether/how school districts are tied to parcels.
  - Attributes linked to parcels: Name any specific school district attribute(s) that are linked to parcels.

## Custodian

\*\*

#### Maintenance

\*\*

## **Standards**

• \*\*

## **Election Boundaries**

e.g., Voting Districts, Precincts, Wards, Polling Places, etc.

**Layer Status** 

• \*\*

## Custodian

\*\*

## Maintenance

• \*\*

## **Standards**

• \*\*

## **Utility Districts**

e.g., Water, Sanitary, Electric, etc.

**Layer Status** 

\*\*

## Custodian

\*\*

#### Maintenance

\*\*

## **Standards**

• \*\*

## **Public Safety**

e.g., Fire/Police Districts, Emergency Service Districts, 911 Call Center Service Areas, Public Safety Answering Points, Healthcare Facilities

```
Layer Status
  **
Custodian
  **
Maintenance
  **
Standards
  **
```

## **Lake Districts**

**Laver Status** \*\* Custodian • \*\* Maintenance \*\* **Standards** \*\*

## **Native American Lands**

**Layer Status** \*\* Custodian \*\* Maintenance \*\* **Standards** \*\*

## **Other Administrative Districts**

e.g., County Forest Land, Parks/Open Space, etc. **Layer Status** • \*\* Custodian \*\* Maintenance \*\* **Standards** \*\*

## Other Layers

## **Hydrography Maintained by County or Value-Added**

e.g., Hydrography maintained separately from DNR or value-added, such as adjusted to orthos **Layer Status** 

\*\*

```
Custodian

• **

Maintenance

• **

Standards

• **
```

## **Cell Phone Towers**

Layer Status

• \*\*

Custodian

• \*\*

Maintenance

• \*\*

Standards

• \*\*

## **Bridges and Culverts**

Layer Status

\*\*

Custodian

\*\*

Maintenance

\*\*

Standards

\*\*

## Other

e.g., Pipelines, Railroads, Non-Metallic Mining, Sinkholes, Manure Storage Facilities, etc. Layer Status

\*\*

Custodian

\*\*

Maintenance

• \*\*

**Standards** 

• \*\*

\*\*DELETE THIS FROM THE FINAL DOCUMENT\*\*

Copy the "Other" subsection to use as a template for any additional specific layers you wish to add.

# 3 LAND INFORMATION SYSTEM

The WLIP seeks to enable land information systems that are both modernized and integrated. Integration entails the coordination of land records to ensure that land information can be shared, distributed, and used within and between government at all levels, the private sector, and citizens.

One integration requirement is listed under s. 16.967(7)(a)(1), Wis. Stats., which states that counties may apply for grants for:

The design, development, and implementation of a land information system that contains and
integrates, at a minimum, property and ownership records with boundary information,
including a parcel identifier referenced to the U.S. public land survey; tax and assessment
information; soil surveys, if available; wetlands identified by the department of natural
resources; a modern geodetic reference system; current zoning restrictions; and restrictive
covenants.

This chapter describes the design of the county land information system, with focus on how data related to land features and data describing land rights are integrated and made publicly available.

## **Current Land Information System**

## **Diagram of County Land Information System**

\*\*DELETE THIS FROM THE FINAL DOCUMENT\*\*

## **Diagram of County Land Information System**

- This **optional section** features a diagram that documents your county's land information system and the various inter-organizational workflows it encompasses.
- A diagram of the county land information system might include the following offices involved with the creation and maintenance of land information:
  - Land Information Officer
  - GIS technician
  - Register of Deeds
  - Treasurer
  - Real Property Lister
  - Public safety or emergency communications office
  - County surveyor
  - Zoning administrator
  - Any other departments/offices
- Examples appear below. Click for an enlarged view.
- If you choose not to include a diagram, delete this entire section, including the section heading.








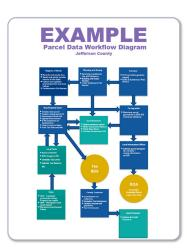
## **County Parcel Data Workflow Diagram**


\*\*DELETE THIS FROM THE FINAL DOCUMENT\*\*

## **County Parcel Data Workflow Diagram**

- This **optional section** features a diagram that documents your county's parcel mapping and tax roll process. The diagram can be general and simple. Complex diagrams are welcome, but the purpose of the parcel workflow is for WLIP staff and other readers to better understand the various aspects of parcel data creation and maintenance, which greatly vary from county to county.
- The workflow diagram for parcel data might depict:
  - Major components of parcel data, especially those referenced by s. 59.72(2)(a), including parcel polygons and tax roll data
  - Integration of parcel polygons with other data/attributes, if applicable
  - Departments/offices/staff involved with the creation and maintenance of parcel data
- Examples appear below. Click for an enlarged view.
- If you choose not to include a diagram, delete this entire section, including the section heading.







## **Technology Architecture and Database Design**

This section refers to the hardware, software, and systems that the county uses to develop and operate computer systems and communication networks for the transmission of land information data.

\*\*DELETE THIS FROM THE FINAL DOCUMENT\*\*

This section refers to the hardware, software, and systems that the county uses to develop and operate computer systems and communication networks for the transmission of land information data.

- Describe the county's land information:
  - Hardware
  - Software
  - Website Development/Hosting Services
- You may be general or detailed in this section.
- Costs associated with ongoing technology expenditures or projected expenditures can optionally be listed elsewhere—specifically, in Chapter 4. As a reminder, the annual "County Retained Fee/Grant Report" due to DOA at the end of the state fiscal year on June 30th provides detailed information on expenditures (so you can report that detailed expenditure information in that form rather than in this plan document).

## **Hardware**

\*\*

\*\*DELETE THIS FROM THE FINAL DOCUMENT\*\*

#### **Hardware**

Describe land information hardware.

## **Software**

\*\*

\*\*DELETE THIS FROM THE FINAL DOCUMENT\*\*

#### **Software**

• Describe land information software.

## **Website Development/Hosting**

\*\*

\*\*DELETE THIS FROM THE FINAL DOCUMENT\*\*

## **Website Development/Hosting**

- Describe website development/hosting
- If applicable, describe use of contractors, consultants, and/or third-party technology for access (e.g., specific web applications, consultants, software developers, offsite hosting).

## **Metadata and Data Dictionary Practices**

## **Metadata Creation**

Metadata creation and maintenance process: \*\*

#### **Metadata Software**

- Metadata software: \*\*
  - The software does generate metadata consistent with the FGDC Content Standard for Digital Geospatial Metadata, and ISO geographic metadata standard 19115.
- Metadata fields manually populated: \*\*

## **Metadata Policy**

Metadata Policy: \*\*

#### \*\*DELETE THIS FROM THE FINAL DOCUMENT\*\*

#### **Metadata Creation**

 Metadata creation and maintenance process: Describe the process for metadata creation and maintenance.

#### **Metadata Software**

- **Metadata software:** Identify the software used to develop and provide access to geospatial metadata (e.g., ArcCatalog, Spatial Metadata Management Software, USGS-developed tools, etc.).
  - State whether the software generates metadata consistent with the FGDC Content Standard for Digital Geospatial Metadata (CSDGM) and/or the International Standards Organization (ISO) geographic metadata standard (19115).
- Metadata fields manually populated: Specify which, if any, metadata fields you manually populate.

## **Metadata Policy**

• **Metadata Policy:** If your office has a policy of minimum metadata requirements, describe it or list any mandatory metadata fields.

## **Municipal Data Integration Process**

• \*\*

## \*\*DELETE THIS FROM THE FINAL DOCUMENT\*\*

- Describe the process by which municipal data is integrated into the county land information system.
- If there are exceptional or notable situations regarding municipal data integration at the county-level, describe them.
  - This might include (but is not limited to) the integration of data for municipal parcel polygons and/or tax roll data for municipalities that maintain that data independently of the county.

## **Public Access and Website Information**

## **Public Access and Website Information (URLs)**

\*\*DELETE THIS FROM THE FINAL DOCUMENT\*\*

- List websites for public access to land information, in a table format, exactly matching the example below.
- This required table must come right after the heading for "Public Access and Website Information/Public Access and Website Information (URLs)." The first of these headings must start at the **top of a fresh page** your final plan document.
- Enter only one URL per cell. Accuracy matters here. These URLs will be aggregated with the other counties and put in the WLIP's County Contacts document, which end-users of the statewide parcel layer and Robinson Map Library use to find the most current county data sources and contacts.

Public Access and Website Information			
GIS Webmapping Application(s) Link - URL	GIS Download Link - URL	Real Property Lister Link - URL	Register of Deeds Link - URL
http://saukgis.co.sauk.wi.us			
** Type URL here, then delete example row (above)	**	**	**

## \*\*DELETE THIS FROM THE FINAL DOCUMENT\*\*

## Public Access and Website Information (URLs)

Column 2. GIS Download Link - URL

- Provide URL for GIS data download, webpage/FTP site dedicated specifically to GIS data download, or OpenData page.
- If the county does not have a GIS download page, write "NONE"

## Single Landing Page/Portal for All Land Records Data URL

http://www.adamscountylandrecords.com

## \*\*DELETE THIS FROM THE FINAL DOCUMENT\*\*

#### Single Landing Page/Portal for All Land Records Data \*\*NEW\*

- If your county has one single URL that provides access to \*all\* land records functions. provide the URL in the Single Landing Page table.
  - This page would link to all four of the areas in the "Public Access and Website Information" table above, and possibly other areas—like zoning, PLSS tie sheets, etc.
- If the county does not have a single landing page/portal, delete this table entirely.

Municipal Website Information		
Municipal Website	Municipal Website URL	
City of Janesville GIS Web Map**	http://www.ci.janesville.wi.us/government/departments-divisions/public-works/planning-services/mapping-services/gis-website-disclaimer	
** Type URL here, then delete example row (above).	**	

## \*\*DELETE THIS FROM THE FINAL DOCUMENT\*\*

## **Municipal Website Information**

- In this **optional section**, you may also optionally add a table or list for municipal websites serving land information data that are maintained or sponsored by municipalities within your county.
  - If applicable, note any municipalities which display county data by accessing county servers (e.g., through county REST end points).
- Delete the municipal table entirely if you do not wish to use it.

## \*NEW\*

## **Data Sharing**

## **Data Availability to Public**

**Data Sharing Policy** 

\*\*

**Open Records Compliance** 

\*\*

#### \*\*DELETE THIS FROM THE FINAL DOCUMENT\*\*

- Data Sharing Policy. Describe your data sharing policy with the public.
- Open Records Compliance. Identify your efforts to comply with Wisconsin's Open Records Law.

## **Data Sharing Restrictions and Government-to-Government Data Sharing**

**Data Sharing Restrictions** 

\*\*

**Government-to-Government Data Sharing** 

• \*\*

#### \*\*DELETE THIS FROM THE FINAL DOCUMENT\*\*

- **Data Sharing Restrictions.** List and describe any restrictions on data distribution, search, download, or data privacy policies, as well as how or where members of the public are able to learn about any data restrictions.
- (This does <u>not</u> include non-public personal information or data otherwise prohibited from public sharing by state or federal statute.)
  - Data Sharing Policy. Provide a URL/hyperlink for any official policies adopted by the county that address land records search or access by members of the public.
- **Government-to-Government Data Sharing.** Describe any government-to-government data sharing policies and practices, if applicable. Delete this section if not applicable.

## **Training and Education**

\*\*

#### \*\*DELETE THIS FROM THE FINAL DOCUMENT\*\*

• Describe, in as much detail as is appropriate, the county's strategy for training and education concerning the county's land information system.

# 4 CURRENT & FUTURE PROJECTS

This chapter lists the current and future land information projects the county is currently undertaking or intends to pursue over its planning horizon. A project is defined as a temporary effort that is carefully planned to achieve a particular aim. Projects can be thought of as the *means* to achieving the county's mission for its land information system.

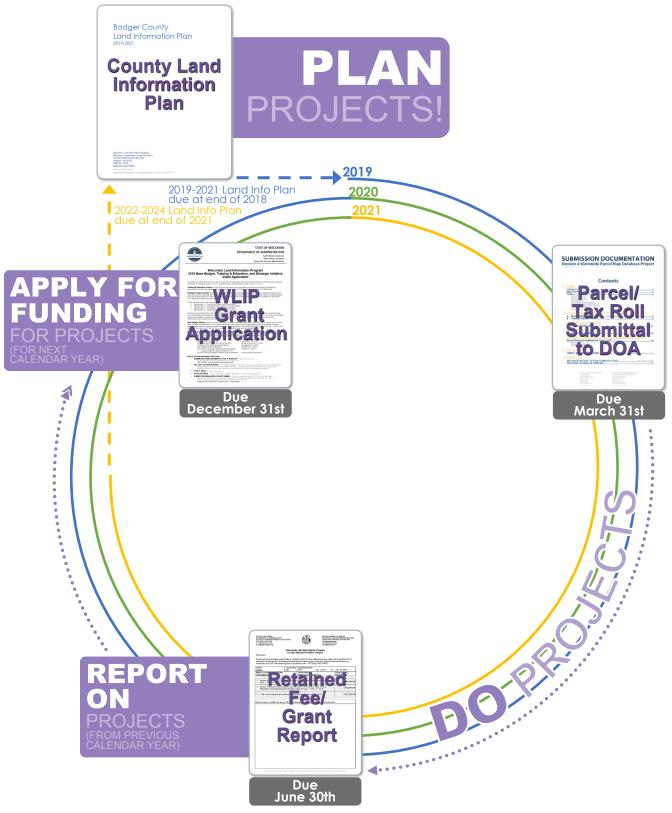


Figure 1. The WLIP Land Information Plan/Grant Project Cycle

#### \*\*DELETE THIS FROM THE FINAL DOCUMENT\*\*

You may either choose to delete the graphic from the previous page, or you can leave it in your final document, if you think it will be helpful for members of your audience.

### \*\*DELETE THIS FROM THE FINAL DOCUMENT\*\*

This chapter lists the current and future land information projects the county is currently undertaking or intends to pursue over its planning horizon.

For each project, identify:

### **Project Title**

- Project Description/Goal
  - (with Land Info Spending Category)
- Business Drivers
- Objectives/Measure of Success
- Project Timeframes
- Responsible Parties
- Estimated Budget Information

#### **Technology Projects**

• If your county foresees or has major technology projects planned, list them in this chapter as a project.

#### **Open Data Projects**

• We welcome and encourage you to include an "Open Data" project in your land information plan in order to make your county GIS data freely and openly available on your county website. The Wisconsin Land Information Council (WLIC) has encouraged the same, by way of a data sharing motion passed on 03/24/2016. However, there are no "requirements" for an open data project. The place where you can find all of the grant project requirements is the grant application document and parcel Submission Documentation.

#### **Project Amendments**

- Remember plans can be amended in the future should other significant projects arise.
- You may need to amend this plan in the future, if you apply for WLIP grant funding for projects that are not yet listed in the county land information plan.

#### **Order of Projects in This Plan Document**

Projects should be listed in the following order:

#### Projects on Benchmark Work

- Project Plan to Maintain Searchable Format (Benchmarks 1 & 2)
- Project Plan for Parcel Completion (Benchmark 3)
- Project Plan for PLSS (Benchmark 4)
  - \*Do not include these project sections if they are not applicable.

#### Projects

- Project #1
- Project #2
- Project #3
- Project #4
- Project #5 . . . and so forth. You can have as many projects as you need.
- Completed Projects (optional)

# \*\*Subheadings for Project Sections\*\*

#### \*\*DELETE THIS FROM THE FINAL DOCUMENT\*\*

# **Project Title**

- Give the project a concise but descriptive title.
  - Ideally, this will match the project title in the WLIP grant application (for upcoming years).
  - The same project will be reported on in the Retained Fee/Grant Report.

# **Project Description/Goal**

- Describe the project or project goal in 1-3 sentences.
- Select the primary Land Info Spending Category.
  - List the primary Land Info Spending Category for the project. Although a project may fit into multiple categories, you will have to select one primary land information spending category in the WLIP grant application and Retained Fee Grant Report.

### **Land Info Spending Categories**

Digital Parcel Mapping

**PLSS** 

Other Parcel Work

Lidar

Orthoimagery

**Address Points** 

**Street Centerlines** 

Software

Hardware

Website Development/Hosting Services

Administrative Activities and Management

Training and Education

Other (Specify)

### **Business Drivers**

• List the business drivers for the project, including the departments affected.

# **Objectives/Measure of Success**

• Describe the objective/measure of success for the project and any defined completion milestone(s).

# **Project Timeframes**

- Provide the start and end dates for the project, as well as any significant milestone dates.
- The timeline can be in table format.

# **Responsible Parties**

• List the staff responsible for the various aspects of the project, including in-house staff and any third-party contractors/vendors.

# **Estimated Budget Information**

- This section gives an estimated budget for project costs, and the source of funding to be used.
- This is a projected, estimated budget to aid planning efforts.
- The WLIP understands that budgeting requires some flexibility. It is certainly acceptable if new funding opportunities or new projects arise after the plan is approved. Plans can be amended to include new projects if necessary.
- Individual cost information can be presented for each project, or the overall budget for all projects combined can be provided in one single table at the end of Chapter 4 (as in the example at the end of this chapter).
- **Budget Ongoing Costs Not Associated with a Specific Project.** You may include in a budget table for "Ongoing Costs," which are costs not associated with a specific project. This may include ongoing technology expenditures like software licenses or staffing costs for general tasks like production of maps for other county departments and responding to public requests for GIS data.

# Project Plan to Maintain Searchable Format (Benchmarks 1 & 2)

# Project Title: Project Plan to Maintain Searchable Format (Benchmarks 1 & 2)

### **Project Description/Goal**

**How Searchable Format Will Be Maintained** 

\*

#### \*\*DELETE THIS FROM THE FINAL DOCUMENT\*\*

- You must include the Project Plan to Maintain Searchable Format (Benchmarks 1 & 2) section if you
  foresee utilizing Strategic Initiative funding for parcel/tax roll formatting to prepare the data submission
  to DOA.
- If you will not use future Strategic Initiative funds for maintaining the Searchable Format, you may delete this entire section, including the section heading. Do <u>not</u> include this section if it is not applicable.

#### **How Searchable Format Will Be Maintained**

- Describe how your county will maintain the searchable format for both Benchmark 1 and 2 each year.
- See the Submission Documentation for details on the Searchable Format.
- Note: LIO certification required upon data submission.

Land information officers will be required to certify that data meets the standards for Benchmark 1 and 2 upon submission of data. Counties will certify their own level of attribute completeness relative to an element occurrence standard. This means that if an element (such as a property address, a total assessed value, total property tax value, etc.) actually occurs for a given parcel, then this element should be included in the submitted dataset. This also means that there may be justifiable omissions from the submitted dataset. Examples might be missing tax data for tax exempt properties, no address when no structure is present on a property, etc.

#### **Business Drivers**

- The Project Plan to Maintain Searchable Format for Benchmarks 1 & 2 is a requirement for those counties who utilize Strategic Initiative funds for parcel/tax roll formatting to prepare the data submission to DOA.
- \*\*

#### \*\*DELETE THIS FROM THE FINAL DOCUMENT\*\*

- The Project Plan to Maintain Searchable Format is a requirement for those counties who utilize Strategic Initiative funds for parcel/tax roll formatting to prepare the data submission to DOA.
- List any other business drivers for the project, including the departments affected.

# **Objectives/Measure of Success**

- The objective is to continue to meet the Searchable Format for Benchmarks 1 & 2 (Parcel and Zoning Data Submission, Extended Parcel Attribute Set Submission).
- \*\*

#### \*\*DELETE THIS FROM THE FINAL DOCUMENT\*\*

- The objective is to meet the searchable format for Benchmarks 1 & 2 (Parcel and Zoning Data Submission, Extended Parcel Attribute Set Submission).
- Describe any other objectives/measures of success for the project and any defined completion

# **Project Timeframes**

Timeline – Project Plan to Maintain Searchable Format **Example**					
Milestone	Duration	Date			
Project start	-	January 1, 2019			
Gather data	1 month	January 1-30, 2019			
Contractor formats data	1 month	February 1-28, 2019			
Project complete	_	March 1, 2019			

# \*\*DELETE THIS FROM THE FINAL DOCUMENT\*\*

### **Project Timeframes**

 Provide the start and end dates for the project, as well as any significant milestone dates.

# **Responsible Parties**

\*\*

#### \*\*DELETE THIS FROM THE FINAL DOCUMENT\*\*

• List the staff responsible for the various aspects of the project, including in-house staff and any third-party contractors/vendors.

# **Estimated Budget Information**

• See table at the end of this chapter for project budget information.

### \*\*DELETE THIS FROM THE FINAL DOCUMENT\*\*

• You can provide project budget information either individually, or combine the budget for all projects and note "See table at the end of this chapter for project budget information."

# **Project Plan for Parcel Completion (Benchmark 3)**

# **Project Title: Project Plan for Parcel Completion (Benchmark 3)**

### **Project Description/Goal**

**Current status of parcel data** 

- Current status of parcel data in the county: \*\*
- Tally of the total number of parcels in digital format: \*\*
- Estimated number of parcels yet to be digitized: \*\*

#### Goals

Number of parcels to be added for the grant project period(s): \*\*

#### Planned approach

• \*\*

#### \*\*DELETE THIS FROM THE FINAL DOCUMENT\*\*

- You must include a **Project Plan for Parcel Completion (Benchmark 3)** section if the county has yet to complete digital parcel mapping for the entire county. This section likely only applies to the counties of Buffalo, Burnett, Crawford, Marquette, and Vernon.
- If your county has reached "maintenance mode" of its digital parcel map, do not include this section. Do not include this section if it is not applicable.

#### **Current status of parcel data**

- Current status of parcel data in the county: Specify.
- Tally of the total number of parcels in digital format: Specify.
- Estimated number of parcels yet to be digitized: Specify.

#### Goals

• Number of parcels to be added for the grant project period(s): Specify.

#### **Planned Approach**

- Planned approach for completing the parcel fabric: Explain.
  - Note. PLSS first approach is an option. Some counties have a plan in place to complete PLSS remonumentation before completing the parcel fabric in a given area. Counties have the option of adopting a "PLSS first approach," where PLSS is prioritized in areas not covered by the parcel fabric. If selecting a PLSS first approach, explicitly note this in the *Project Plan for PLSS (Benchmark 4)*, described below.

#### **Business Drivers**

- The Project Plan for Parcel Completion is a requirement for those counties who utilize Strategic Initiative funds for work related to digital parcel map completion.
- \*\*

#### \*\*DELETE THIS FROM THE FINAL DOCUMENT\*\*

- The Project Plan for Parcel Completion is a requirement for counties who utilize Strategic Initiative funds for work related to digital parcel map completion.
- List any other business drivers for the project, including the departments affected.

### **Objectives/Measure of Success**

- The objective is to meet Benchmark 3 (Completion of County Parcel Fabric) by \*\*date.
- \*\*

#### \*\*DELETE THIS FROM THE FINAL DOCUMENT\*\*

- The objective is to meet Benchmark 3 (Completion of County Parcel Fabric) by \*\*date.
- Describe any other objectives/measures of success for the project and any defined completion milestone(s).

### **Project Timeframes**

\*\*

### **Responsible Parties**

• \*\*

#### \*\*DELETE THIS FROM THE FINAL DOCUMENT\*\*

• List the staff responsible for the various aspects of the project.

# **Estimated Budget Information**

• See table at the end of this chapter.

# **Project Plan for PLSS (Benchmark 4)**

# **Project Title: Project Plan for PLSS (Benchmark 4)**

### **Project Description/Goal**

#### **Planned Approach**

\*\*

#### **Current Status**

- Tally of the total number of corners: See PLSS Layer Status table in Chapter 2.
- Remonumentation status: See PLSS Layer Status table in Chapter 2.
- Coordinate status (accuracy class) if known: See PLSS Layer Status table in Chapter 2.

#### Goals

- Number of corners to be remonumented and/or rediscovered: \*\*
- Number to have new coordinates established: \*\*
- Accuracy class for these new coordinates: \*\*
- Way in which these points will be integrated into the parcel fabric: \*\*

#### **Missing Corner Notes**

Documentation for any missing corner data: \*\*

#### **County Boundary Collaboration**

\*\*

#### \*\*DELETE THIS FROM THE FINAL DOCUMENT\*\*

- You must include this section if the county has yet to complete/reach "maintenance mode" for PLSS completion and integration.
- If your county has reached "maintenance mode," delete this entire section, including the section heading. Do <u>not</u> include this section if it is not applicable.

#### **Planned Approach**

- Planned approach for remonumenting, rediscovering, and establishing survey-grade coordinates for PLSS corners, and integrating corners into the parcel fabric.
  - Due to cost, accessibility, or land ownership, lower-quality coordinates may be substituted. However, lower grade coordinates should be the exception, rather than the rule. In addition, counties may (but are not required to) use Strategic Initiative grant funds to upgrade their PLSS from a NAD 27 coordinate system to a more current datum.

### **Current Status**

- You may answer the Current Status questions with "See PLSS Layer Status table in Chapter 2."
- Current status of PLSS data in the county including:
  - Tally of the total number of corners
  - Their remonumentation status
  - Their coordinate status (accuracy class) if known.
    - Coordinate accuracy classes include survey-grade, sub-meter, and approximate.
      - **SURVEY GRADE** Coordinates collected under the direction of a professional land surveyor, in a coordinate system allowed by s. 236.18(2), and obtained by means, methods and equipment capable of repeatable 2 centimeter or better precision
      - SUB-METER Accuracies of 1 meter or better
      - APPROXIMATE Accuracies of within 5 meters or to coordinates derived from public records and other relevant information

#### Goals

- Goals for the grant project period(s), including:
  - Number of corners to be remonumented and/or rediscovered
  - Number to have new coordinates established
  - Accuracy class for these new coordinates
  - Way in which these points will be integrated into the parcel fabric

#### **Missing Corner Notes**

• Documentation for any missing corner data. Often these will be justifiable exclusions, such as meander corners, corners on public forest land, etc.

#### **County Boundary Collaboration**

- Efforts to collaborate with neighboring counties. Explain.
  - In what ways will your county collaborate with or plan to collaborate with neighboring counties for PLSS updates on shared county borders?

### **Business Drivers**

- The Project Plan for PLSS is a requirement for those counties who utilize Strategic Initiative funds for work related to PLSS completion and integration.
- \*\*

### \*\*DELETE THIS FROM THE FINAL DOCUMENT\*\*

- The Project Plan for PLSS is a requirement for those counties who utilize Strategic Initiative funds for work related to PLSS completion and integration.
- List any other business drivers for the project, including the departments affected.

### **Objectives/Measure of Success**

- The objective is to meet Benchmark 4 (Completion and Integration of PLSS) by \*\*date.
- \*\*

#### \*\*DELETE THIS FROM THE FINAL DOCUMENT\*\*

- The objective is to meet Benchmark 4 (Completion of and Integration of PLSS) by \*\*date.
- Describe any other objectives/measures of success for the project and any defined completion milestone(s).

# **Project Timeframes**

Timeline – Project Plan for PLSS **Example**					
Milestone	Duration	Date			
Project start	_	January 1, 2019			
Hire contractor	1 month	January 1-31, 2019			
Contractor remonumentation	1 year	Feb 1, 2019-Feb 1, 2020			
Project complete	_	February 1, 2020			

# **Responsible Parties**

\*\*

# **Estimated Budget Information**

• See table at the end of this chapter.

# \*\* Project - Example/Template \*\*

# Project #1: Indexing of documents by geography in GIS

### **Project Description/Goal**

- To expand the use of document imaging and GIS to "geocode" documents to geography (such as permits) and make them available to the public via the Internet.
- Land Info Spending Category: PLSS (also affects Parcel Mapping, and Other Layers)

#### **Business Drivers**

- County business data lacks detailed location information, making it less useful
- County land information system contains some ambiguous addresses
- Increase efficiency of Zoning Department with geocoded permits
- Call-Before-You-Dig hotline lacks detailed location information
- Need to improve routing and delivery of Social Services Department
- County surveyor need to access tie sheets in the field

### **Objectives/Measure of Success**

- Permits 100% geocoded
- Geographically indexed apps available on the county website

### **Project Timeframes**

Timeline – Project #1 Title					
Milestone	Duration	Date			
Project #1 start	_	May 1, 2019			
Index permits	1 month	May 1–June 30 2019			
Index tie sheet and other records	4 months	June 1–Sept 30, 2019			
Build apps	3 months	Oct 1–Dec 31, 2019			
Project complete	-	Dec 31, 2019			

### **Responsible Parties**

• GIS technician (75%), Contractor to input data for index (25% for 3 months)

# **Estimated Budget Information**

See table at the end of this chapter.

# **Project #2: Title**

# **Project Description/Goal**

• \*

Land Info Spending Category: \*\*

#### **Business Drivers**

\*

# **Objectives/Measure of Success**

\*\*

# **Project Timeframes**

\*

### **Responsible Parties**

\*

# **Estimated Budget Information**

• See table at the end of this chapter.

# **Project #3: Title**

# **Project Description/Goal**

\*

Land Info Spending Category: \*\*

#### **Business Drivers**

\*\*

# **Objectives/Measure of Success**

\*\*

### **Project Timeframes**

\*\*

### **Responsible Parties**

• \*

### **Estimated Budget Information**

• See table at the end of this chapter.

# **Project #4: Title**

# **Project Description/Goal**

\*\*

Land Info Spending Category: \*\*

### **Business Drivers**

\*\*

# **Objectives/Measure of Success**

• \*

# **Project Timeframes**

\*\*

# **Responsible Parties**

• \*:

# **Estimated Budget Information**

• See table at the end of this chapter.

# **Project #5: Title**

# **Project Description/Goal**

\*\*

Land Info Spending Category: \*\*

#### **Business Drivers**

\*\*

# **Objectives/Measure of Success**

• \*\*

### **Project Timeframes**

\*\*

# **Responsible Parties**

\*\*

### **Estimated Budget Information**

• See table at the end of this chapter.

# **Project #6: Title**

### **Project Description/Goal**

\*

Land Info Spending Category: \*\*

#### **Business Drivers**

\*

# **Objectives/Measure of Success**

• \*

### **Project Timeframes**

\*

# **Responsible Parties**

• \*

# **Estimated Budget Information**

• See table at the end of this chapter.

# Project #7: Title

# **Project Description/Goal**

\*

Land Info Spending Category: \*\*

#### **Business Drivers**

\*

# **Objectives/Measure of Success**

\*\*

### **Project Timeframes**

\*

# **Responsible Parties**

\*

# **Estimated Budget Information**

• See table at the end of this chapter.

# **Project #8: Title**

# **Project Description/Goal**

\*

Land Info Spending Category: \*\*

#### **Business Drivers**

\*

# **Objectives/Measure of Success**

\*\*

### **Project Timeframes**

• \*\*

### **Responsible Parties**

\*

# **Estimated Budget Information**

• See table at the end of this chapter.

# **Project #9: Title**

# **Project Description/Goal**

\*

Land Info Spending Category: \*\*

#### **Business Drivers**

\*\*

### **Objectives/Measure of Success**

\*

# **Project Timeframes**

\*\*

# **Responsible Parties**

• \*\*

# **Estimated Budget Information**

See table at the end of this chapter.

\*\*DELETE THIS FROM THE FINAL DOCUMENT\*\*

#### To Add More Projects (Project #9, #10, etc.)

- Copy and paste a blank project section.
- Text in the document formatted as Heading 1 and Heading 2 shows up in this Table of Contents. Alter the headings and styles as you wish. In Chapter 4, if you put your cursor next to each "Project Title" and select Style ► Heading 2, your projects will show in the Table of Contents.
- It is helpful for DOA staff if you keep *Heading 1* and *2* so they show in Table of Contents, and helpful if \*all\* projects are displayed in the Table of Contents.
- **Delete** any unused project sections.

# **Completed Projects**

\*\*

### \*\*DELETE THIS FROM THE FINAL DOCUMENT\*\*

- You may include an **optional section** for "Completed Projects" which might simply be a list or table of projects the county has accomplished since the last time the county land information plan was updated.
- Delete this entire section, including the section heading, if this section is not applicable.

# \*\* Estimated Budget Information – Example \*\*

# **Estimated Budget Information (All Projects)**

			Land Info Plan	
Project Title	Item	Unit Cost/Cost	Citations Page # or section ref.	Project Total
1) Indexing of documents to	GIS technician position	75% of \$60,000 = 45,000		
geography in GIS	Old teermielen pesition	1370 01 400,000 13,000	these references here	
9009:upy 0.5			will make it easier for	
			you to fill out the next	
			grant application)	
	GIS contractor from	\$10,000		_
	Company XYZ	<b>\$10,000</b>		
	Company X12			55,000
2) Countywide integration of	Real Property Lister	25% of \$60,000 = 15,000		_
tax/assessment data with parcel polygons		2370 61 \$00,000 13,000		45.000
				15,000
3) 100% PLSS remonumentation with survey grade GPS coordinates	Surveyor position	25% of \$60,000 = 15,000		-
	GPS unit	20,000		-
				45,000
4) Project #4				
5) Project #5				
<u> </u>				
6) Project #6				
7) Project #7				
8) Project #8				

#### \*\*DELETE THIS FROM THE FINAL DOCUMENT\*\*

#### \*\*END OF DOCUMENT\*\*

- 1. Save your work.
- 2. Update the **Table of Contents** on page 2
- 3. Save document as a PDF file—with working hyperlinks if possible.
  - a. If Acrobat plug-in is enabled in Word, make sure you go to "Preferences" and check "**Add Links**"
  - b. File ▶ Print ▶ Select "Adobe PDF" as your printer ▶ Check for working links
  - c. File ▶ Save as Adobe PDF ▶ Check for working links
- 4. Submit the final plan.
  - a. Upload at www.sco.wisc.edu/parcels/upload (This is the alternative upload page for the Wisconsin Statewide Parcel Map Initiative. This is where you should upload your plan.)
- 5. Plan to do a voluntary review of two peer's plans when they are made available to you. Wait for an email from DOA with details.
- 6. Allow one month for DOA grant administrator to review your plan.
- 7. Implement revisions from DOA, and your peers as deemed appropriate.
- 8. Secure county Land Information Council approval.
  - a. Often this takes the form of a vote at a **council meeting** (which you may need to **schedule in advance**).
  - b. Attach either:
    - the meeting minutes and/or
    - any resolution adopted/approved
      - ▶ you may wish include them as an appendix to the final plan PDF (or email them to DOA separately)
  - c. County board approval is encouraged but not required
- 9. Submit the <u>final</u> plans with documentation of county land information council approval by December 31, 2018.

. . . .